
Facebook Post - March 19th 2024: (Updated)

https://www.facebook.com/richmondrailtrail/posts/pfbid02sWffAjsYYeGwuSQ6PFyYptjSEN84Q3SxQKbgax2r9D43aLh97QmcpJFHfV9TMKDSI

From Terry J. Lewin (RVRT Inc. Vice-President - RVRT Supporters' Group)

Stay Tuned - Development of the 'Shiraz to Shore' Trail Proposal by Hunter JO is gathering pace.

Congratulations to Kim Carland, Tim Askew and Hunter Joint Organisation of Councils (Hunter JO) - and the participating Councils and numerous stakeholder groups - for their ongoing efforts developing and refining the proposed 100+ km *Shiraz to Shore* Trail Proposal.



Hopefully, it won't be too long before we see a finalised Concept Plan, Business Case, Pitch Video, and overall Hunter Cycling Strategy - all designed to simultaneously promote the region as a major cycling tourism destination and to directly benefit local communities, families and businesses.

Thanks to all of our RVRT supporters.

CONSTRUCTIVE COMMENTS AND FEEDBACK WELCOME.

RVRT Inc. contact information:

WEBSITE: https://richmondalerailtrail.org.au/

FACEBOOK: https://www.facebook.com/richmondrailtrail/

Secretary & Treasurer: Sam Reich

Email: rvrt.inc@gmail.com
Telephone: 0418 402 644 (Sam)

President: Billy Metcalfe

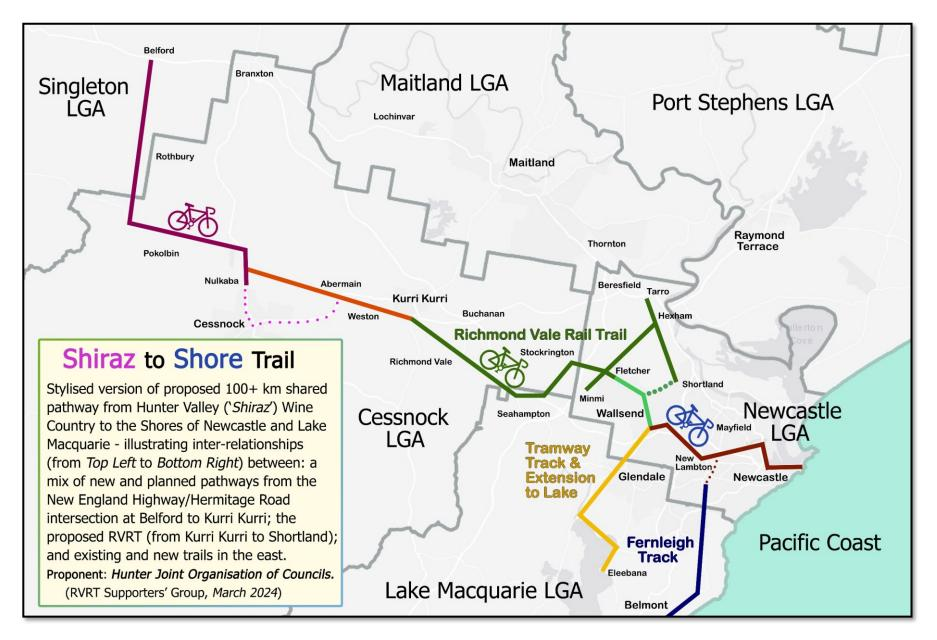
Email: wmetcalfe@bigpond.com Telephone: 0417 453 152 (Billy)

Vice-president: Terry Lewin

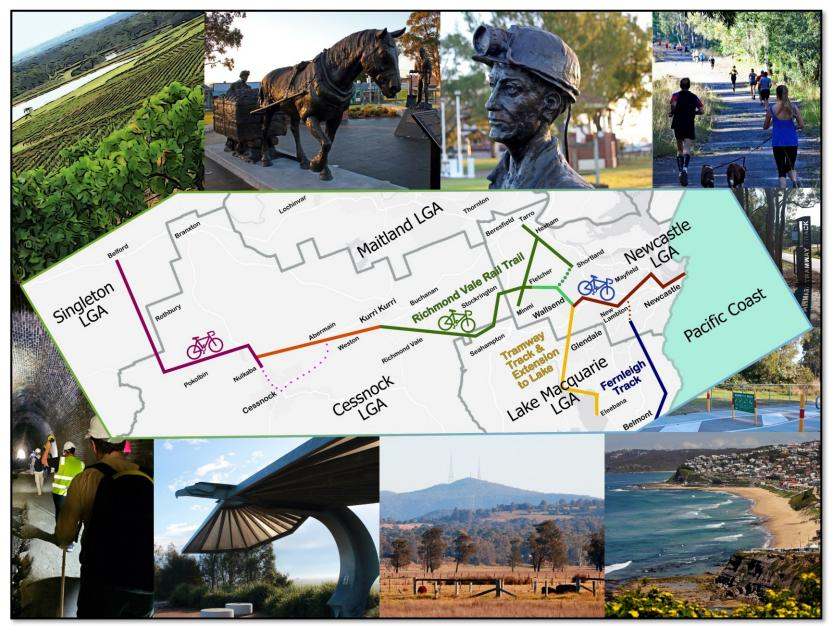
Email: Terry.Lewin@bigpond.com
Telephone: 0404 439 616 (Terry)

Congratulations Connecting Communities to Kim Carland, Tim Askew Conservation Areas & Hunter JO for their ongoing development of the *Shiraz to Shore* Trail Proposal Some extracted images from the RVRT Supporters' Group contribution to the Pitch Video which is currently being finalised - Kau-Ma Park Fletcher (March 11th 2024).

Picture 1. Extracted images from RVRT Supporters' Group contribution to the Pitch Video currently being finalised by Hunter JO.



Picture 2. Stylised version of 100+ km Shiraz to Shore Trail - March, 2024 - with the Richmond Vale Rail Trail (RVRT) identified as approx. the middle third.



Picture 3. Extract from stylised version of proposed Shiraz to Shore Trail (see Picture 2), with a sample of our previous images.