PEOPLE POWER

20 years Community Managed Bushlands \$20 million donated time 20 events to celebrate

OUR PRESENTATION

Active Transport Conference, Newcastle – 27 September 2017

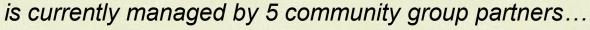


1. Parklands – Partnership Culture

2. Making the Impossible Possible

3. Outcomes and Impact





- Friends of Wodonga Rail Trail (various partners)
- Bonegilla Rail Trail Advisory Group Inc.
- Tallangatta Rail Trail Advisory Group Inc.
- Koetong Shelley Development Association Inc.
- Parklands Albury Wodonga Ltd (appointed Trustee).



is...

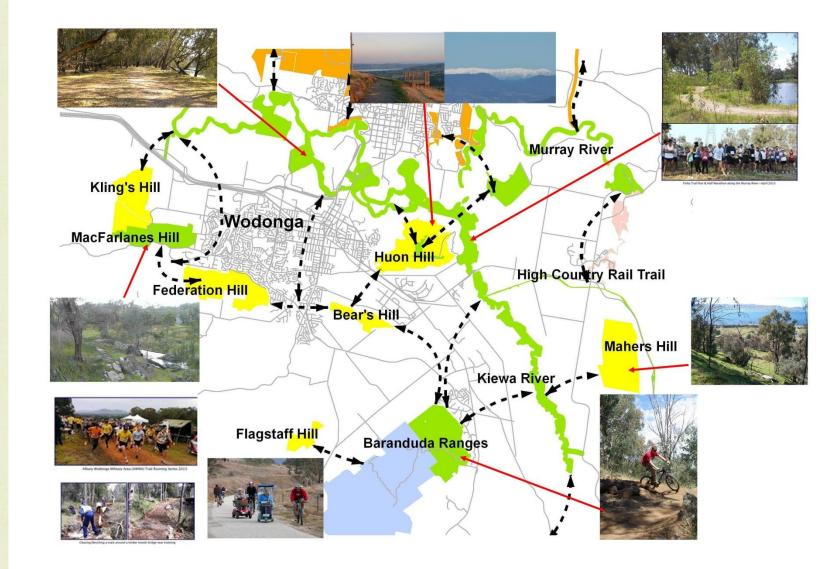
- Not-for-profit
- Community-managed
- Deductible gift recipient
- Social Enterprise

...and over the past year...

- 12 "Friends" Groups
- 3,107 volunteers
- 107 partner organisations and groups
- \$911,000 worth of time invested by the community



WHERE: river, mountain bike & rail trails



OUR PRESENTATION

Active Transport Conference, Newcastle – 27 September 2017



1. Parklands – Partnership Culture

2. Making the Impossible Possible

3. Outcomes and Impact

MAKING THE IMPOSSIBLE POSSIBLE...

THE CHALLENGE:

• 112km rail trail with 33 bridges

WHAT WE HAVE DONE:

No feasibility study, no recurrent income ... just lots of people & persistence.



86km fenced, revegetated, gravelled & accessible Wodonga to Shelley

86km of 112km publicly accessible for \$337,000 in surfacing

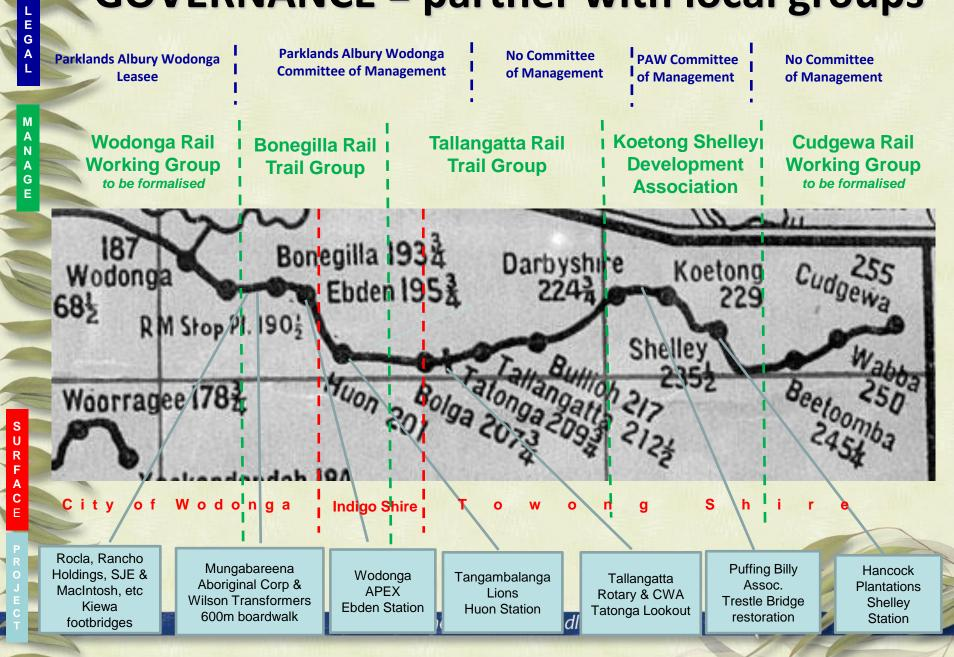
- 18km sealed (1.5metre wide)
- 24km gravelled
- 26km working to establish horse trail

19 of 33 bridges replaced, restored or benched around for \$395,000 plus \$1.3 million for 600 metre Sandy Creek bridge

- 4 bridges to restore (one underway)
- 7 bridges to bench tracks around
- 3 bridges requiring safety hand rails (underway)



GOVERNANCE = partner with local groups





PEOPLE FIRST APPROACH:

Individuals share their gifts when they are in association with one another.



TRACKS AROUND: eight bridges





In partnership with Tallangatta Rail Trail Advisory Group & Shelley Koetong Development Assoc.

SMALLER BRIDGES: around big bridges

RESTORE SIX BRIDGES: mill timber & rebuild

FROM:





Koetong Creek

Darbyshire Creek

Dry Forest Creek

PLATFORM SIGNS






Laser-cut steel lettering

The longer the name, the heavier the sign!







VISITOR ATTRACTION: bike rides



Whistlestop High Tea (Sandy Creek to Tallangatta)

• Attracts 160 people x 3 years

Tallangatta Tall Trestle Treadle (Corryong to Tallangatta)

• Attracts 90 people x 10 years


VISITOR ATTRACTION: trail runs

EXISTING (5+ years)

- **Riverina Trail Running Series**
- Milk Run (Tangambalanga Lions) **FROM 2018**
- Marathon running festival



GRADED SURFACE: horse trail riding



Basic graded trail, gates & creek crossings

Establish multi-day supported family friendly horse ride(s) with potential for new equestrian businesses to operate year round

Build the Upper Murray's brand "Man From Snowy River Bush Festival"



OUR PRESENTATION

Active Transport Conference, Newcastle – 27 September 2017



1. Parklands – Partnership Culture

2. Making the Impossible Possible

3. Outcomes and Impact

IMPACT: Youth Employment



OUR IMPACT LAST YEAR:

- 18 youths employed
- 2 refugees employed

OUR 20 YEAR IMPACT:

- 31 Indigenous employees
- 56 casuals (youths & unemployed)
- 160+ youth traineeships (six months)
- 1,000+ people recovering from mental illness or unemployed involved in six month training programs

IMPACT: health benefits of connecting with nature



disAbility involvement: 10 year volunteer program with Murray Valley Centre & procure revegetation materials Also youths at Job Centre, SITE & TAFE

Healthy Active Ageing : being physically active and socialising help to live healthy, happy and active life as you get older.

Balancing farming and recreation: pedestrian stock grids to keep stock off roads

IMPACT: create jobs & growth



IMPACT: landscape scale conservation



Slopes to Summit Great Eastern Ranges partnership.. Over 700 nestboxes installed for threatened species (eg gliders)

Hunter Valley Great Eastern Ranges partners...Regent Honeyeater recovery along Merriwa to Sandy Hollow railway corridor.







LOCALIZE FOOD SYSTEM: bike food trail



Business

Council Covernment

Neichloutes