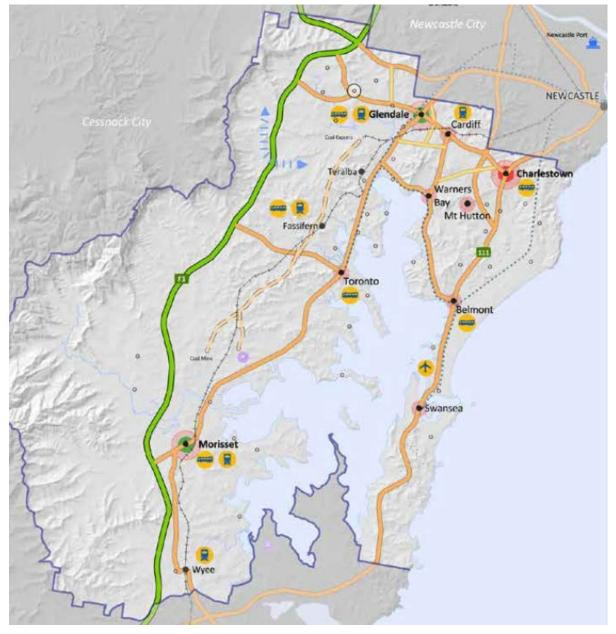


Tipping the scales

Putting people back into street design

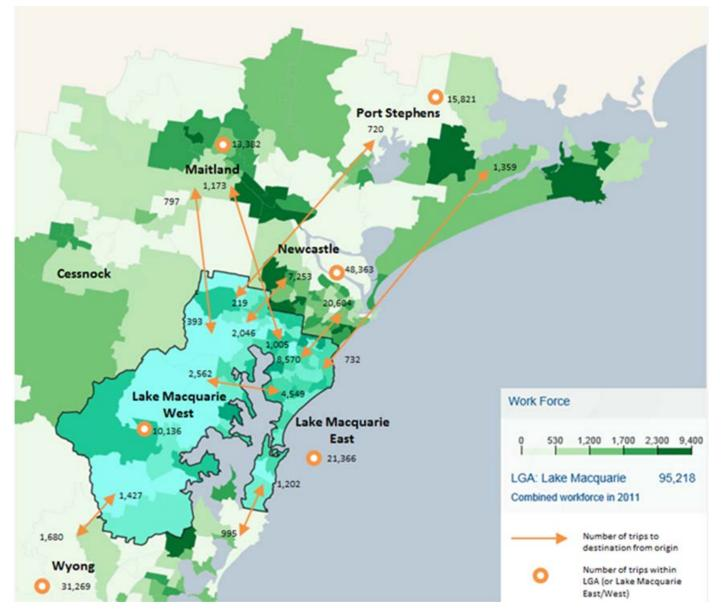
Karen Partington Senior Strategic Planner Integrated Planning Department





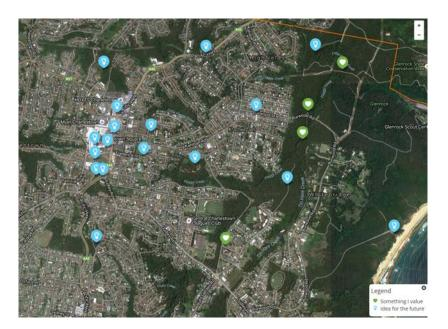
LMCC, Lifestyle 2030 Strategy





ABS Census Data 2011, Journeys to Work

#Shapeyourfuture





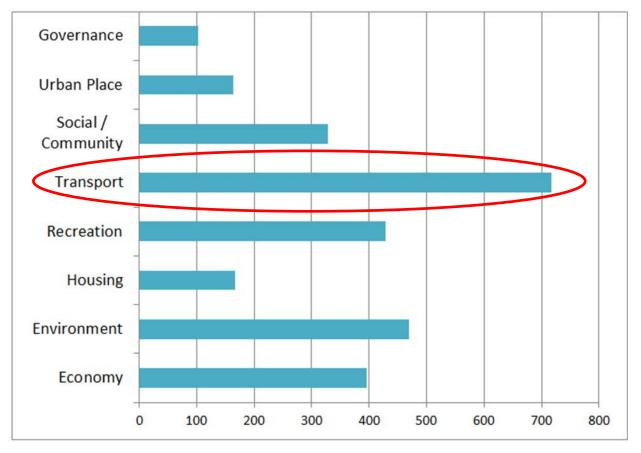






Summary of comments by category

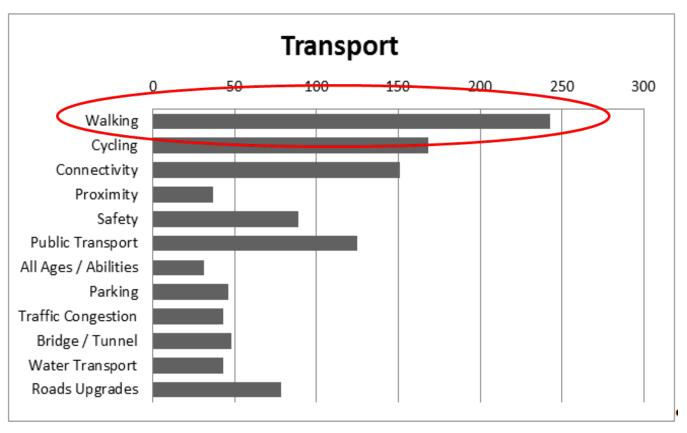




City Vision & Values – Stakeholder Engagement Summary Report 2016

Transport Comments





City Vision & Values – Stakeholder Engagement Summary Report 2016

What the community was saying...



"Our centres need to be connected together by wide shared pathways (separated from roads), better public transport and better access"

> "Footpaths! How about some equity for those who prefer to walk!"

"Traffic lights! I'd like to get across the road with my kids without being squashed by a truck."

"The 'walkability' of our suburbs is appalling. There's a serious lack of footpaths." "How about planning for people instead of cars?"

"Cycleways improve the road network efficiency by allowing those who choose to ride to destinations."

OUR VISION

Lake Macquarie is a City with a lake at its heart encircled by distinctive towns and villages.

We balance our cherished environments with our need for great spaces to live and visit, smart transport options and a thriving economy; which adapt and strive to be fair for all.

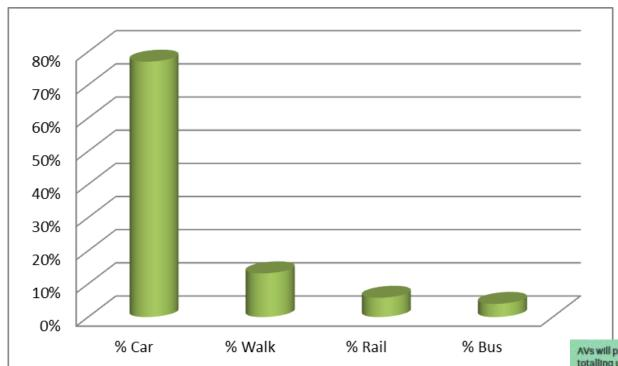






Lake Mac trips by mode 2016

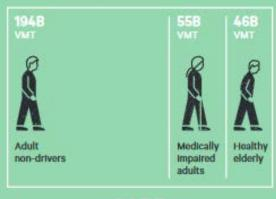




Trend to continue towards 2050

AVs will potentially grow the total VMT by 14%, totalling up to 295 billion additional VMT.

AVs providing new demand for auto travel

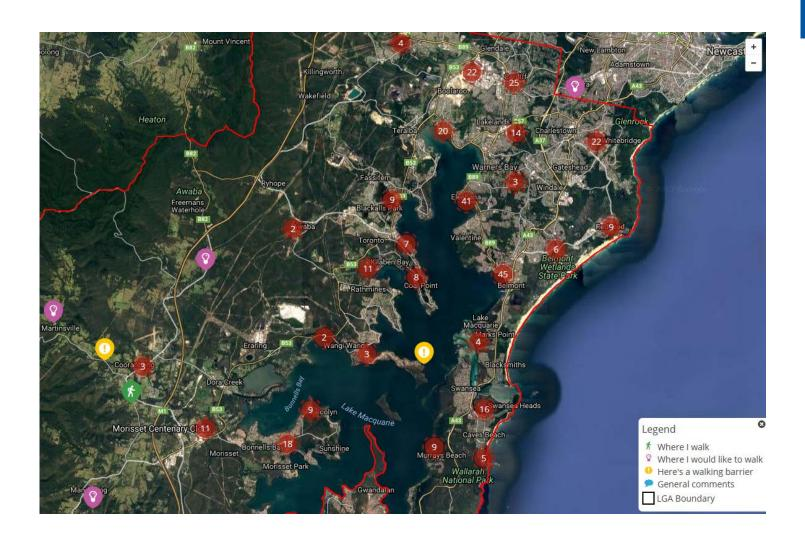


295B

Additional Vehicle Miles Traveled (US)

Lake Mac Walks – online engagement





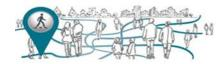






Join us at a free Public Forum and Practitioner Workshop on Wednesday 8 March 2017 at the Lake Macquarie Performing Arts Centre at Warners Bay.

Lake Macquarie City Council receives frequent feedback from the community about walking and cycling in Lake Macquarie and the Hunter Region. We want to ensure the region plans better so people can choose to walk more.











Lake Macquarie City Council

retail spent

According to Transport for London analysis, pedestrians usually spend 65% more than drivers.

"The economic value of walking has been described as the walking economy. There is a direct link between the city's economic prosperity and the safety and convenience of the pedestrian experience."

- City of Melbourne, 2012

-49%

vacancy rate

Expanding walking facilities in Manhattan's Union Square North reduced commercial vacancies by up to 49%.

+300%

increase in visitors

The transformation of the pedestrian environment in London's *Trafalgar Square* led to a dramatic increase in visitors. ⁵²

13:1

benefits vs costs

Recent studies on the economic benefits of walking interventions show an average benefit-to-cost ratio of 13:1.87



-74%

In Kansas City, crime in Kessler Park dropped by 74% the year that 2.6 miles around it were turned carfree on weekends.³⁰

Adults who live in the most activity-friendly neighbourhoods do 48 to 89 minutes more physical activity per week than those in less active-friendly neighbourhoods

International Physical Activity and Environment Network, *The Lancet,* April 2016

-67% pedestrian crashes

In New York City, a painted median and other traffic calming measures in the Bronx have lowered speed and pedestrian injuries.²⁴ +3.1 friends per person

Residents of a street with 2,000 vehicles per day have three times as many friends as one with 16,000 vehicles. 43









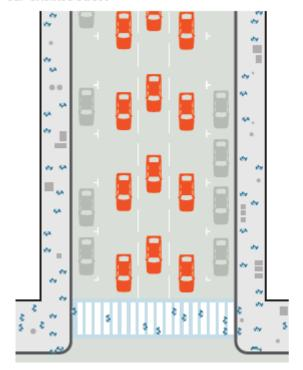
The spaces, structures, and surfaces that shape our streets must be rethought, reimagined, and redesigned to function more efficiently and effectively for the needs of more people.

We must be creative about the infrastructure we already have, and improve the capability of urban streets to support a healthy, liveable, and sustainable future for generations to come.

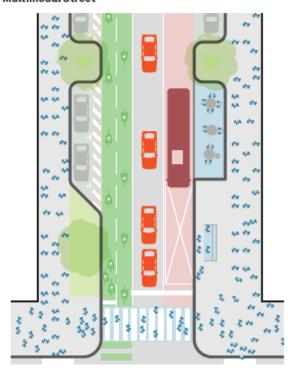
Michael Bloomberg
Founder, Bloomberg Philanthropies
Former Mayor of the City of New York







Multimodal Street





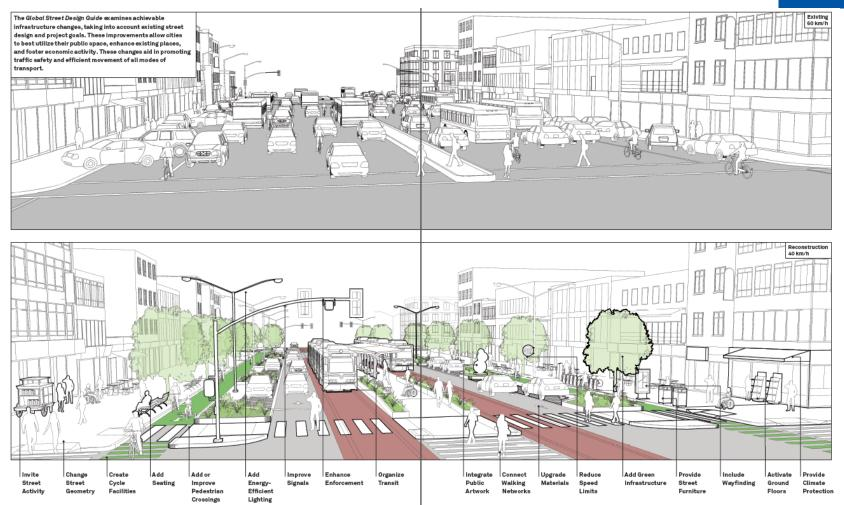
Total capacity: 12,300 people/h



Total capacity: 30,100 people/h*

Redesigning Streets - What is possible?

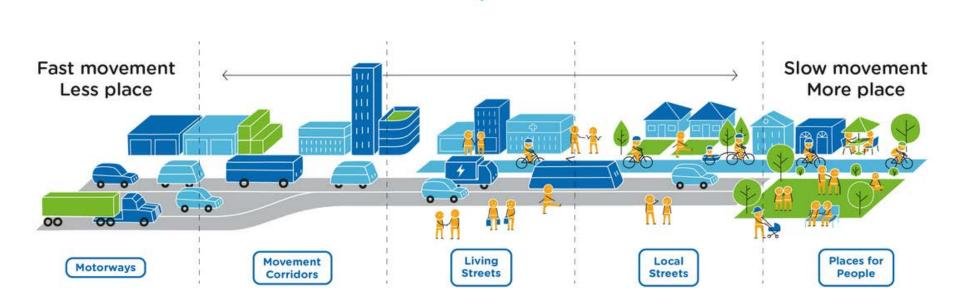






Transport for NSW – Future Transport Strategy

Balancing freight movement and place



https://future.transport.nsw.gov.au/community-themes/placemaking/

How might this look for Lake Mac?





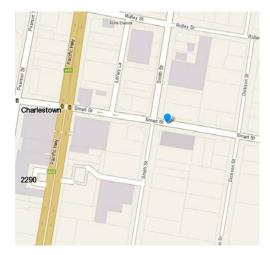




How might this look for Lake Mac?











Questions?

Karen Partington Senior Strategic Planner Integrated Planning Department